


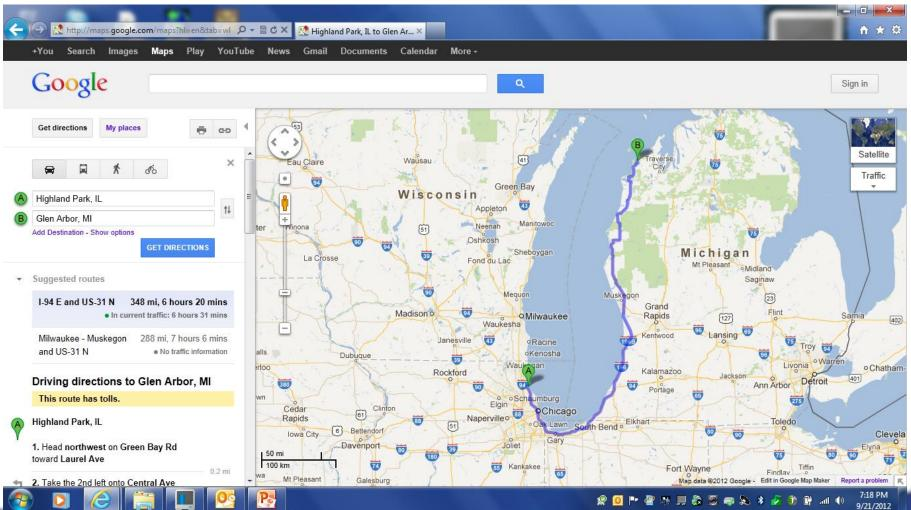
W5LUA/9 EN45wf September 2012

Al Ward September 20, 2012

WWW.NTMS.ORG

EN62ce to K2YAZ/8




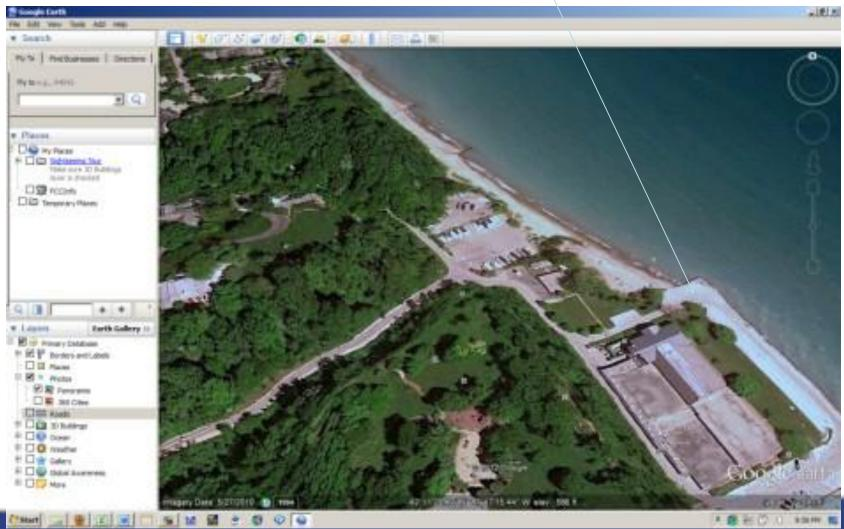


WWW.NTMS.ORG


2

Highland Park, Illinois EN62ce






W5LUA Sept 2012 Rover




Microwave

Worked W9ZIH in EN51nv at 45 miles on 10 GHz through these trees!






W5LUA Dual Band 10/24 GHz with elevation toward W9ZIH







Worked WA8RJF at 350 miles from EN52wf in Illinois on 2M






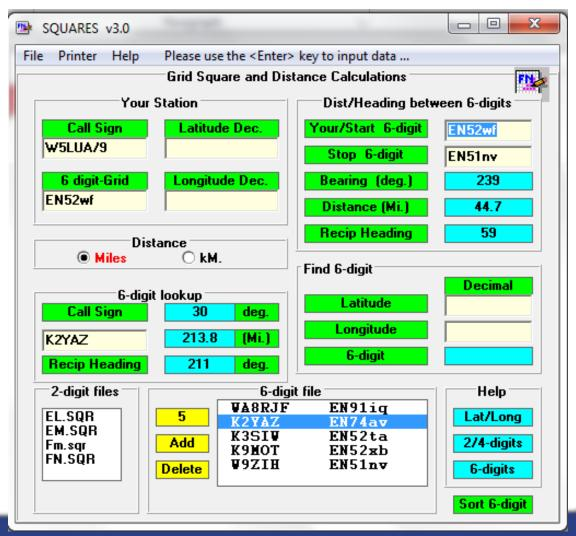
View toward WA8RJF






WA3JUF Software

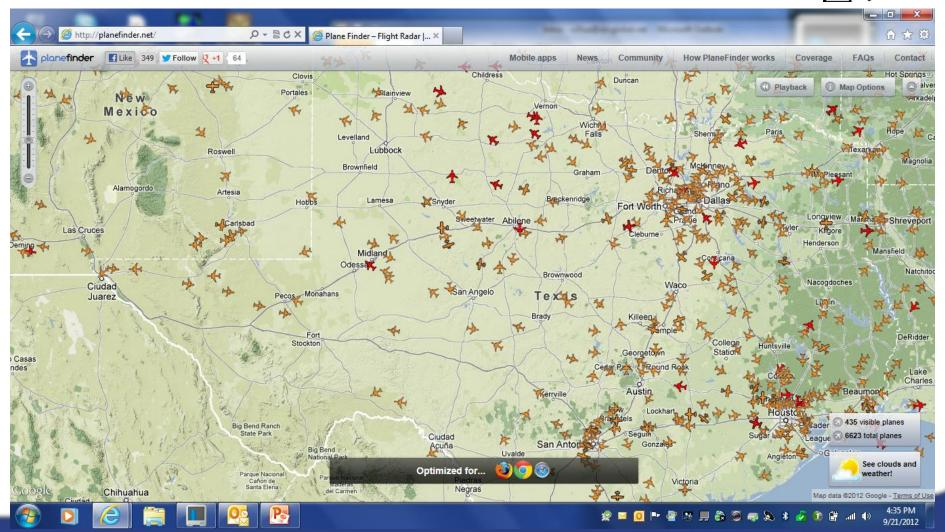





WWW.NTMS.ORG 9

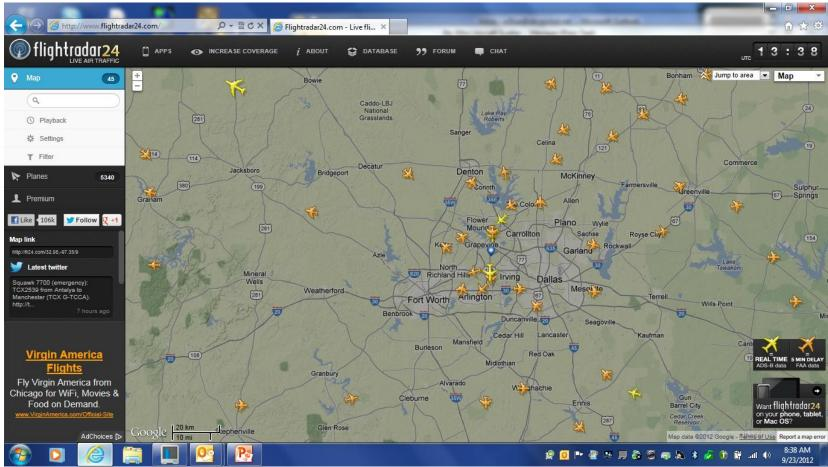
http://planefinder.net/





: http://www.flightradar24.com/





WWW.NTMS.ORG 11